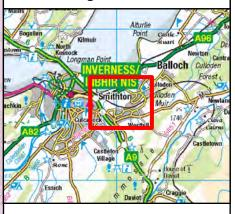
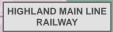


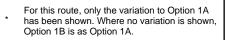
© Crown copyright and database right 2017. All rights reserved. Ordnance Survey Licence number 100046668.

## Figure 11.2



| Lege | end   |
|------|---|
|      | Study Area (Visual Envelope Map)                                  |
|      | Proposed A96 Dualling Inverness to Nairn (including Nairn Bypass) |
| —    | Route Option 1A   |
| 0    | SuDS basin  |
|      | Route Option 1B*  |
| 0    | SuDS basin  |
| 1    | Local Landscape Character (LLCA)<br>Photography Location          |
| Loca | Landscape Character Areas   |
|      | Coastal Lowlands Forest Edge<br>Farming LLCA                      |
|      | Enclosed Farmed Landscapes LLCA                                   |
|      | Enclosed Firth LLCA   |
|      | Inverness Urban Fringe and<br>Culloden LLCA                       |





| 0   | OCT 2017  | Final               | KR       | МК     | KS    | GT      |  |  |
|---|-----------|---------------------|----------|--------|-------|---------|--|--|
| Rev.  | Rev. Date | Purpose of revision | Orig/Dwn | Checkd | Rev'd | Apprv'd |  |  |
| SF Bothwell Street, Glasgow, G2 7HX, UK.<br>Tet -44(0)/141 Z43 8000<br>www.jacobe.com |           |                     |          |        |       |         |  |  |
|   |           |                     |          |        |       |         |  |  |
| A9/A96 Inshes to Smithton   |           |                     |          |        |       |         |  |  |
| Draw  | ing title |                     |          |        |       |         |  |  |
| DMRB Stage 2<br>Local Landscape Character   |           |                     |          |        |       |         |  |  |

## Areas (LLCA) Route Options 1A & 1B

| Drawing Status FINAL   |               |          |          |  |  |  |  |  |
|--|---------------|----------|----------|--|--|--|--|--|
| Scale  | 1:12,000 @ A3 | DO NOT S | CALE     |  |  |  |  |  |
| Jacobs No.   | B2103501      |          |          |  |  |  |  |  |
| Drawing number   | Figure 11.2   |          | Rev<br>0 |  |  |  |  |  |
| This drawing is not to be used in whole or part other than for the intended<br>purpose and project as defined on this drawing. Refer to the contract for full<br>terms and conditions. |               |          |          |  |  |  |  |  |