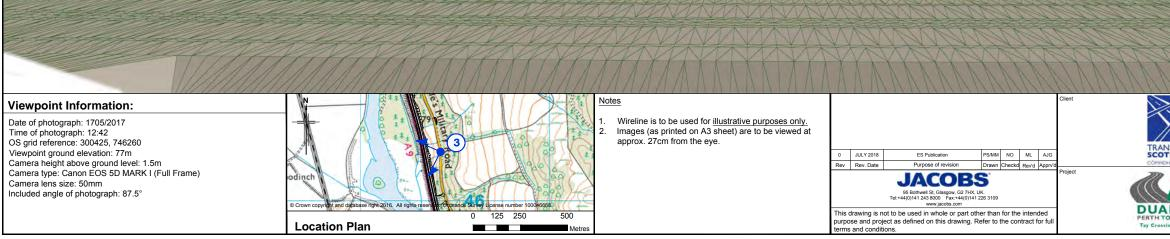





Viewpoint 3 - Predicted Wireline View from General Wade's Military Road, north of Warren Lodge looking west across the River Tay towards the Tay Forest Park





Viewpoint 4 - Existing View from the B898, north of Woodinch looking north-east towards Rotmell Farm



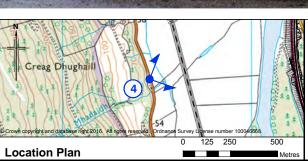
Viewpoint 4 - Predicted Photomontage View (Year 15) from the B898, north of Woodinch looking north-east towards Rotmell Farm



lotes

# Viewpoint Information:

Date of photograph: 16/05/2017 Time of photograph: 10:20 OS grid reference: 299460, 746637 Viewpoint ground elevation: 59m Camera height above ground level: 1.5m Camera type: Canon EOS 5D MARK I (Full Frame) Camera lens size: 50mm Included angle of photograph: 87.5°



 Photomontage is to be used for <u>illustrative purposes</u> <u>only.</u>
 Images (as printed on A3 sheet) are to be viewed at approx. 27cm from the eye.



Viewpoint 5 - Existing View from Dowally Cottages, Dowally looking west towards Dowally Farm and Farmhouse



Viewpoint 5 - Predicted Photomontage View (Year 15) from Dowally Cottages, Dowally looking west towards Dowally Farm and Farmhouse



Camera lens size: 50mm Included angle of photograph: 87.5°





.

.

95 Bothwell St, Glasgow, G2 7

ns and conditions.


This drawing is not to be used in whole or part other than for the intended purpose and project as defined on this drawing. Refer to the contract for ful





Viewpoint ground elevation: 56m Camera height above ground level: 1.5m Camera type: Canon EOS 5D MARK I (Full Frame) Camera lens size: 50mm Included angle of photograph: 87.5°





1	227		0
	(	Л	
1		-	
D	UA	LL	NG
PER	THTO	INVI	ERNESS
Tay	Crossi	ng to B	alliniulg


### Sheet 6 of 11 FINAL 1:20,000 @ A3 B2140003 DO NOT SCALE Rev 0 Figure 14.11



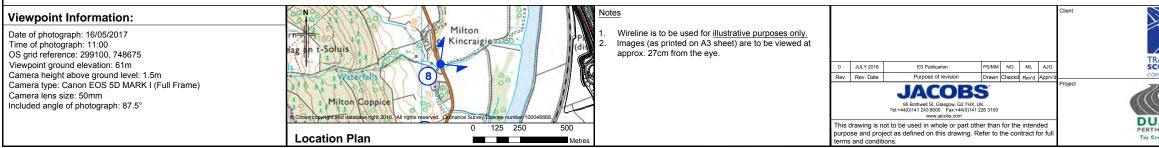
Viewpoint Information:	Milton Coppice	Notes		Client
Date of photograph: 19/12/2017 Time of photograph: 12:26 OS grid reference: 299087, 748245 Viewpoint ground elevation: 65m Camera height above ground level: 1.5m	aless bert Burb Certenalbert	<ol> <li>Wireline is to be used for <u>illustrative purposes only.</u></li> <li>Images (as printed on A3 sheet) are to be viewed at approx. 27cm from the eye.</li> </ol>	0         JULY 2018         ES Publication         PS/MM         NO         ML         AJG           Rev         Rev. Date         Purpose of revision         Drawn         Checkd         Rev/d         Apprvd	Ti Sa
Camera type: Canon EOS 5D MARK I (Full Frame) Camera lens size: 50mm Included angle of photograph: 87.5°	Sophia Dow Far		95 Bothwell St. Glasgow, G2 7HX, UK Tet+44(0)141 224 3000 Fax:+44(0)141 225 3109 www.jackac.com	Project
	0         125         250         500           Location Plan         Metres         Metres		This drawing is not to be used in whole or part other than for the intended purpose and project as defined on this drawing. Refer to the contract for full terms and conditions.	PERT

RANSPORT CONCLAND CONCLAND	Drawing title	Drawing tite Environmental Statement Viewpoint 7			
				Sheet 7	7 of 11
	Drawing status		FINAL		
	Scale	1:20,000	@ A3	DO NOT	SCALE
	Jacobs No.	B2140003			
JALLING	BIM no.				
TH TO INVERNESS Crossing to Balliniuig	Drawing number	Figure	14.12		Rev 0

Viewpoint 8 - Existing View from B898 at Milton of Kincraigie looking north-east towards Guay



Viewpoint 8 - Predicted Wireline View from B898 at Milton of Kincraigie looking north-east towards Guay





Viewpoint 9 - Existing View from the U163, Guay to Tulliemet Road, south of Guay Lodge looking west towards Guay Farmhouse



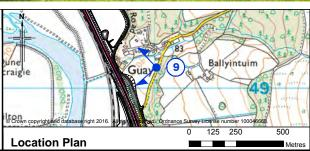
Viewpoint 9 - Predicted Photomontage View (Year 15) from the U163, Guay to Tulliemet Road, south of Guay Lodge looking west towards Guay Farmhouse



Votes

# **Viewpoint Information:**

Date of photograph: 17/05/2017 Time of photograph: 12:05 OS grid reference: 300010, 749110 Viewpoint ground elevation: 77m Camera height above ground level: 1.5m Camera type: Canon EOS 5D MARK I (Full Frame) Camera lens size: 50mm Included angle of photograph: 87.5°



Wireline is to be used for <u>illustrative purposes only</u>.
 Images (as printed on A3 sheet) are to be viewed at approx. 27cm from the eye.





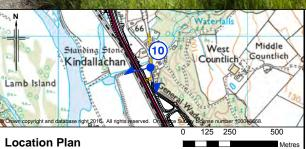
Viewpoint 10 - Predicted Photomontage View (Year 15) from the southern edge of Kindallachan near Bracken Cottage looking south-west towards the Tay Forest Park




2

# Viewpoint Information:

Date of photograph: 16/05/2017 Time of photograph: 15:34 OS grid reference: 299488, 749835 Viewpoint ground elevation: 59m Camera height above ground level: 1.5m Camera type: Canon EOS 5D MARK I (Full Frame) Camera lens size: 50mm Included angle of photograph: 87.5°




Photomontage is to be used for <u>illustrative purposes</u> <u>only.</u> Images (as printed on A3 sheet) are to be viewed at approx. 27cm from the eye.







Viewpoint 11 - Predicted Photomontage View (Year 15) from the B898 at Balmacneil looking east towards Haugh of Kilmorich and properties in the north of Kindallachan



JACOBS

This drawing is not to be used in whole or part other than for the intended purpose and project as defined on this drawing. Refer to the contract for ful

ns and conditions.

Camera lens size: 50mm Included angle of photograph: 87.5°



		Sheet 11 of 11
Drawing status	FINAL	
Scale	1:20,000 @ A3	DO NOT SCALE
Jacobs No.	B2140003	
BIM no.		
Drawing number	Figure 14.16	Rev 0

DUALLING