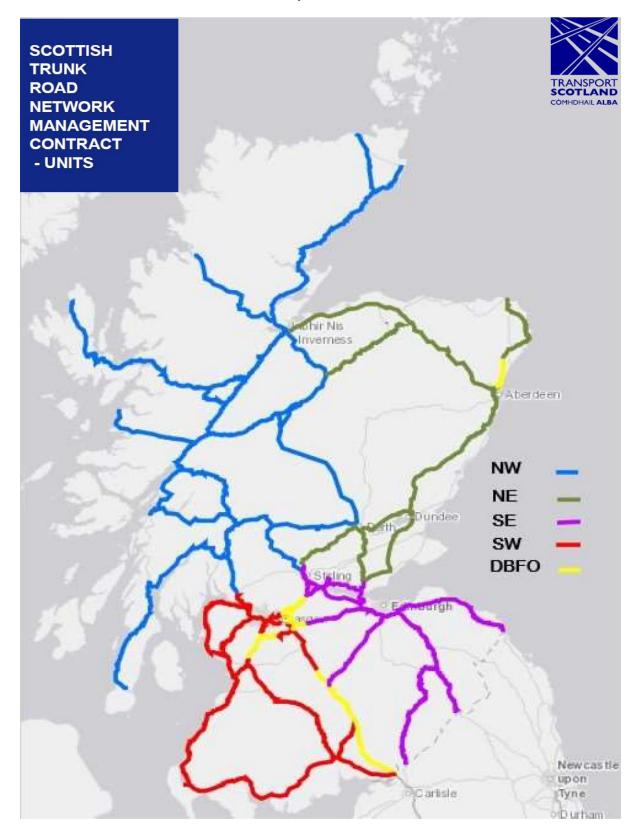
#### **South East Unit**

**Attachment 1.1 Scottish Trunk Road Map** 



#### **South East Unit**

Attachment 1.2 Trunk Roads Inside boundaries of unit at Commencement of service date

Table 1.2.1 Trunk Roads Inside boundaries of unit at Commencement of service date

Item	Description
1	M8/A8 Edinburgh - Greenock Trunk Road from its junction of the A720 at and
	including Hermiston Roundabout Edinburgh leading generally westwards for a
	distance of 41 kilometres or thereby to the junction of the A8 with the M8 at
	Newhouse, including that part of the said Trunk Road branching generally north-
	eastwards west of Edinburgh for a distance of 2 kilometres or thereby to its
	junction with the M9 south of Newbridge Roundabout Edinburgh.
2	M90/A90 Edinburgh – Fraserburgh Trunk Road from the M9 Junction 1A at
	Humbie leading generally north for a distance of 18 kilometres or thereby to the
	M90 Junction 3 at Halbeath including the Queensferry Crossing and
	incorporating the A90 section from M90 Junction 1 to M90 Junction 1A.
3	M90/A90 Edinburgh - Fraserburgh Trunk Road from A90 Dalmeny leading
3	generally westwards for a distance of 1 kilometre or thereby to A90 Scotstoun
	Junction/M90 Junction 1.
4	A9000 Queensferry – North Queensferry from A90 Echline Junction generally
	northwards for a distance of 4.2 kilometres or thereby to M90 Ferrytoll Junction
	1B, including the Forth Road Bridge.
5	A823(M) Pitreavie Spur Trunk Road from its junction with the M90 Junction 2
	at Masterton leading generally westwards for a distance of 1.5 kilometres or

#### **South East Unit**

	thereby to its junction with the A823 but excluding Pitreavie Roundabout Dunfermline.
6	MO/AO Edinburgh Stirling Thurse Trunk Dead from its junction with the MO
6	M9/A9 Edinburgh - Stirling - Thurso Trunk Road from its junction with the M8
	south of Newbridge Roundabout Edinburgh leading generally north-westwards
	for a distance of 52 kilometres or thereby to its junction with the A9 at but
	excluding Keir Roundabout Stirling and including Bannockburn Roundabout
	Stirling (M9 Junction 9).
7	M80 Glasgow – Stirling Trunk Road from the M80 Junction 4 Haggs leading
	generally north-eastwards for a distance of 31 kilometres to its junction with the
	M9 at Bannockburn Interchange Stirling (M9 Junction 9).
8	M876/A876 Dennyloanhead – Kilbagie Roundabout Trunk Road (1) from its
	junction with the M80 at Bankhead Interchange Dennyloanhead Falkirk leading
	generally north-eastwards for a distance of 9 kilometres or thereby to its junction
	with the M9 at Hill of Kinnaird Interchange Stenhousemuir (M9 Junction 8); and
	(2) from its junction with the M9 at Kinnaird House Interchange Stenhousemuir
	(M9 Junction 7) leading generally north-eastwards for a distance of 8 kilometres
	or thereby to the termination of the A876 at the Kilbagie Roundabout.
9	A1 Edinburgh - Berwick Upon Tweed Trunk Road from a point lying to the
	west of its junction with the A720 at Old Craighall Edinburgh leading generally
	eastwards for a distance of 77 kilometres or thereby to the Scotland – England
	border.
10	A720 Edinburgh City Bypass from its junction with the A1 at and including Old
	Craighall Roundabout Edinburgh leading generally westwards for a distance of
	22 kilometres or thereby to a point lying to the north of its junction with the M8
	at Hermiston Interchange Edinburgh.

#### **South East Unit**

11	A6091/A7 Melrose - Galashiels - Carlisle Trunk Road from its junction with
	the A68 at but excluding Ravenswood Roundabout Newtown St. Boswells
	leading generally south-westwards for a distance of 86 kilometres or thereby to
	the Scotland – England border.
12	A68 Edinburgh - Newcastle Upon Tyne Trunk Road from its junction with the
	A720 at the Millerhill Junction leading generally south-eastwards for a distance
	of 83 kilometres or thereby to the Scotland – England border.
13	A702 Edinburgh - Abington Trunk Road from its junction with the A720 at and
10	including the northernmost roundabout at Lothianburn Junction Edinburgh
	leading generally south-westwards for a distance of 59 kilometres or thereby to
	its junction with the A74(M) at and including the west most roundabout leading
	on to the A74(M) at Abington Interchange (A74(M) Junction 13).
	on to the 7th 1(m) at 7thington interestiange (7th 1(m) deficient 10).
14	A985 Kincardine - Rosyth Trunk Road from Higgins' Neuk Roundabout
	generally eastwards for a distance of 22 kilometres or thereby to its junction with
	the M90 at and including Admiralty Roundabout (M90 Junction 1).
15	A977 Gartarry Roundabout – Kincardine Trunk Road from and including the
10	Gartarry Roundabout, Clackmannanshire, to and including the Toll Road
	junction where it meets the A876, and then on to the junction with the A985 at
	the Longannet Roundabout, Kincardine, a distance of 5 kilometres or thereby.
16	The main carriageway and slip roads of the A1 as follows have special road
	status. The main carriageways and designated slip roads from a point 70 metres
	east of the point where the B6415 crosses under the A1 at Old Craighall to the western edge of Thistly Cross Junction.
	The length of main carriageways and slip roads of the A720 as follows have
	special road status. The main carriageways and designated slip roads from the

#### **South East Unit**

	junction with the M8 at Hermiston Gait as shown, at its junction with Calder F				
	and to its junction with the A1 at Old Craighall and including the Sheriffhall				
	roundabout.				

#### **South East Unit**

#### **Attachment 1.3 Trunk Road Boundaries**

**Table 1.3.1 Trunk Road Boundaries Drawing Register** 

Item	Drawing title	Drawing number
1	A84 interface with M9	1.3.1 – 001
1	A04 IIIterrace with ivis	1.5.1 – 001
2	A702 interface with M74 Abingdon	1.3.1 – 002
3	M8 interface to M8 DBFO	1.3.1 – 003
4	M9 interface with A9 Keir Roundabout	1.3.1 – 004
5	M80 interface with M80 DBFO	1.3.1 – 005
6	M90 interface with A92	1.3.1 - 006
	Key:	
	Road inside unit :	
	Road outside unit :	

#### **South East Unit**

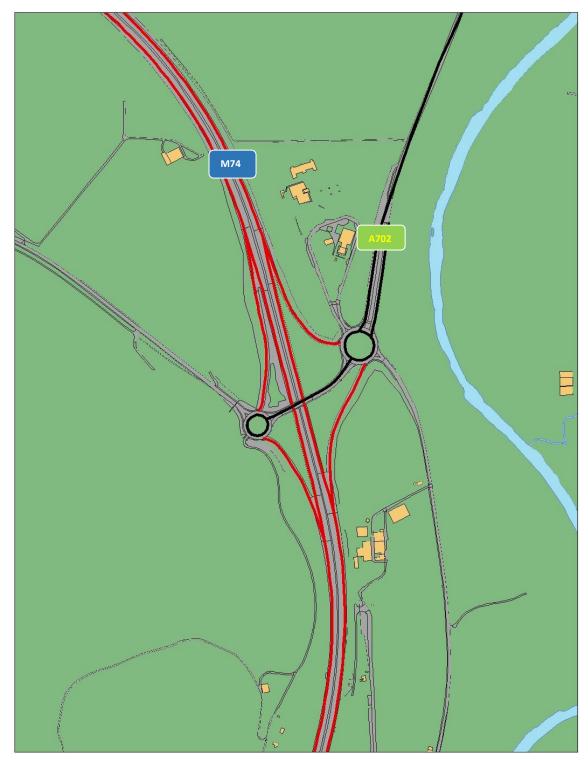
#### 1.3.1 - 001 - A84 interface with M9



This map has been produced using Ordnance Survey Data (c) 2019 - Licence Number 100046668 This map can only be used as part of their NMC Operating Company Contracts by selected tenderers or the appointed contractor

#### **South East Unit**

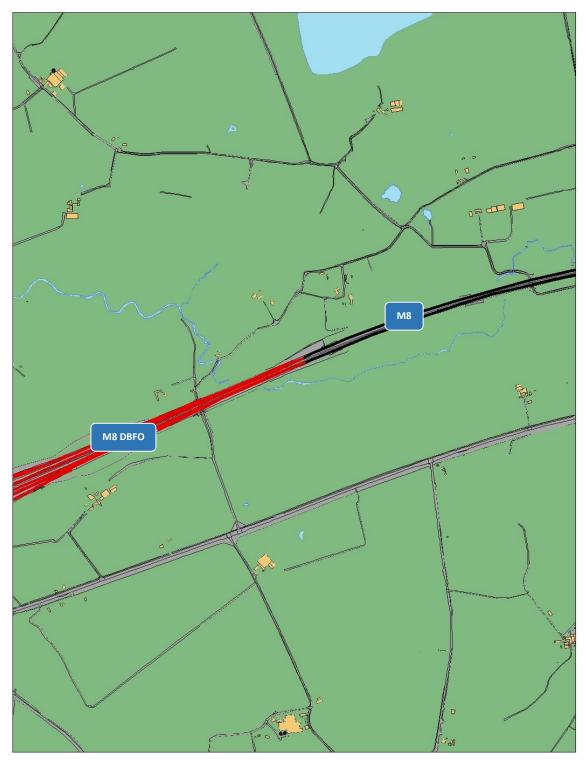
#### <u>1.3.1 - 002 – A702 interface with M74 Abington</u>



This map has been produced using Ordnance Survey Data (c) 2019 - Licence Number 100046668 This map can only be used as part of their NMC Operating Company Contracts by selected tenderers or the appointed contractor

#### **South East Unit**

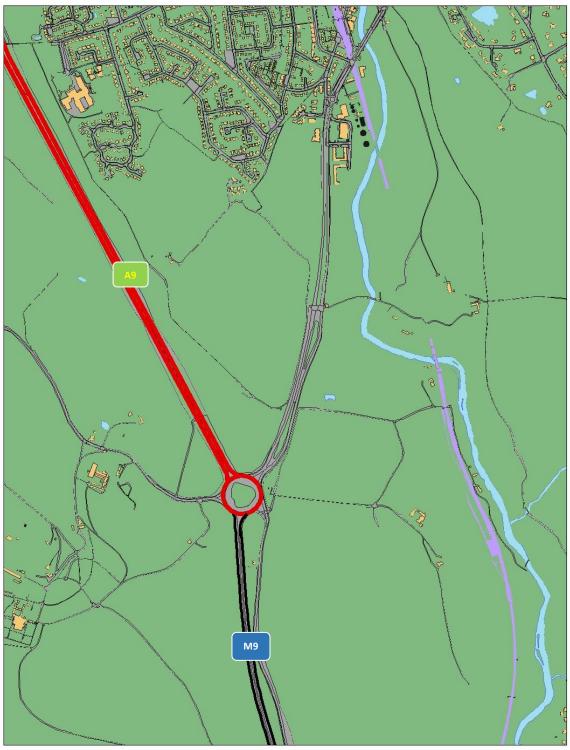
# 1.3.1 - 003 - M8 interface with M8 DBFO



This map has been produced using Ordnance Survey Data (c) 2019 - Licence Number 100046688 This map can only be used as part of their NMC Operating Company Contracts by selected tenderers or the appointed contractor

#### **South East Unit**

#### 1.3.1 - 004 - M9 interface with A9 Keir Roundabout



This map has been produced using Ordnance Survey Data (c) 2019 - Licence Number 100046668 This map can only be used as part of their NMC Operating Company Contracts by selected tenderers or the appointed contractor

#### **South East Unit**

#### 1.3.1 - 006 - M80 interface with M80 DBFO



This map has been produced using Ordnance Survey Data (c) 2019 - Licence Number 100046668 This map can only be used as part of their NMC Operating Company Contracts by selected tenderers or the appointed contractor

#### **South East Unit**

#### 1.3.1 - 006 - M90 interface with A92



This map has been produced using Ordnance Survey Data (c) 2019 - Licence Number 100046668 This map can only be used as part of their NMC Operating Company Contracts by selected tenderers or the appointed contractor

#### **South East Unit**

#### Table 1.3.2 Other Trunk Road items which are included in the unit

The following drawings, which are included in this Annex, show other Trunk Road items which are included in the Unit:

(i)	Drawing No 1.3.2 - 007	Other Trunk Road items which will be included in the Unit,
(ii)	Drawing No 1.3.2 - 008	Other Trunk Road items which will be included in the Unit,
(iii)	Drawing No. 1.3.2 - 009	Other Trunk Road items which will be included in the Unit,
(iv)	Drawing No. 1.3.2 - 010	Other Trunk Road items which will be included in the Unit,
(v)	Drawing No. 1.3.2 – 011	Other Trunk Road items which will be included in the Unit.
(vi)	Drawing No. 1.3.2 - 012	Other Trunk Road items which will be included in the Unit.
(vii)	Drawing No. 1.3.2 - 013	Other Trunk Road items which will be included in the Unit.
(viii)	Drawing No. 1.3.2 - 014	Other Trunk Road items which will be included in the Unit.
(ix)	Drawing No. 1.3.2 - 015	Other Trunk Road items which will be included in the Unit.

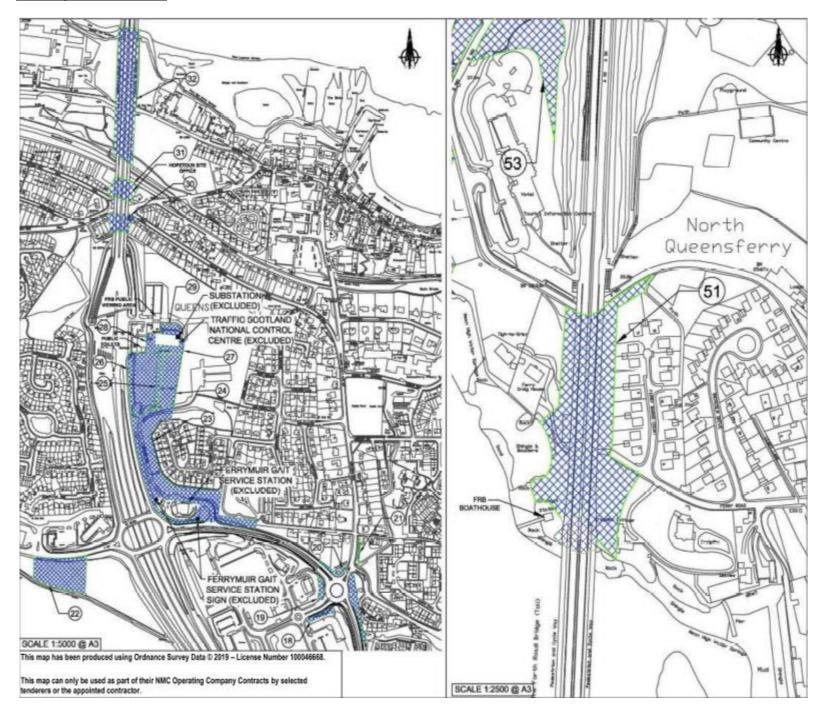
Reference numbers to parcels of land included in the Unit indicated on the above drawings, refer to Table 1.4.1.A

#### **Drawing Details**

The drawings have been prepared using information available at the time and areas under construction may be subject to change.

#### **South East Unit**

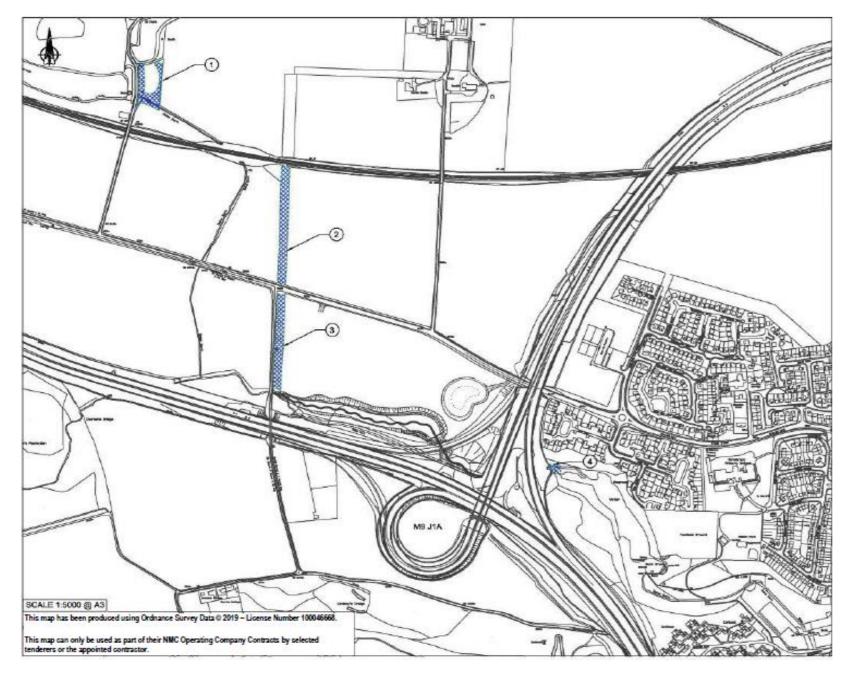
#### Drawing No 1.3.2 - 007



signed for and on behalf	of the Scottish Ministers	signed for and on behalf of		
y		by		
n				
t	Authorised Signatory	on	Director/Company Secretary/	
		at	Authorised Signatory*	

# South East Unit

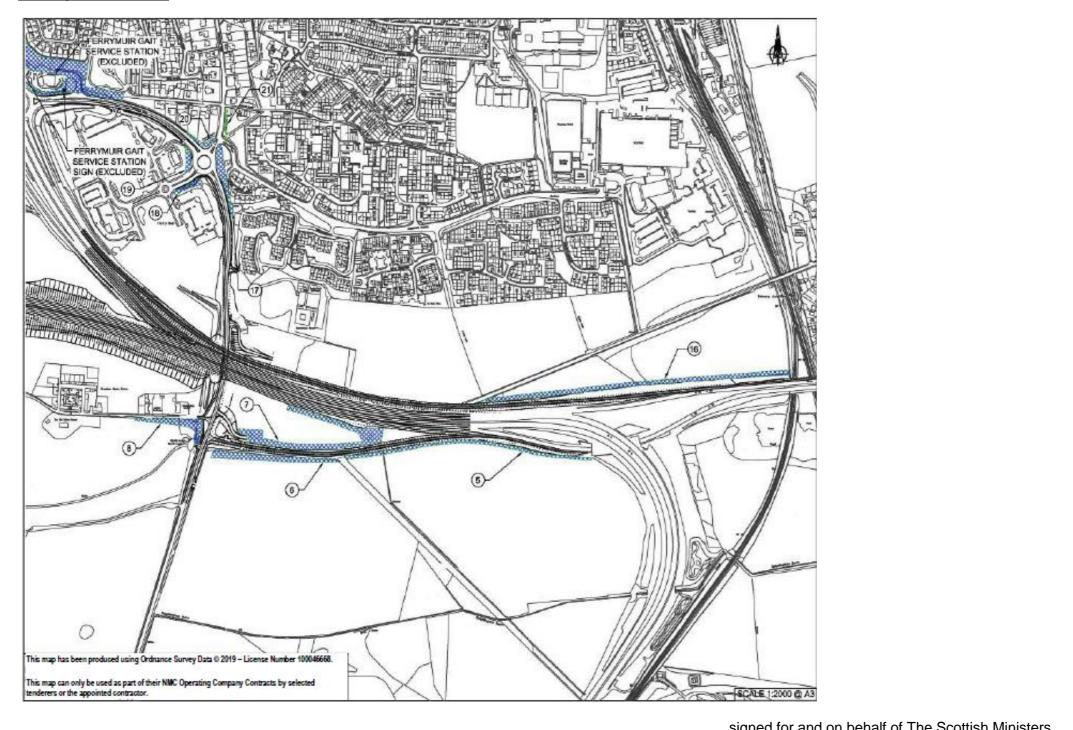
#### Drawing No 1.3.2 - 008



signed for and on behal	f of The Scottish Ministers	signed for and on behalf of		
у		by		
n	Authorized Cinaston		Diagram 20	
4	Authorised Signatory	on	Director/Company Secretary/	
l		at	Authorised Signatory*	
		αι		

#### **South East Unit**

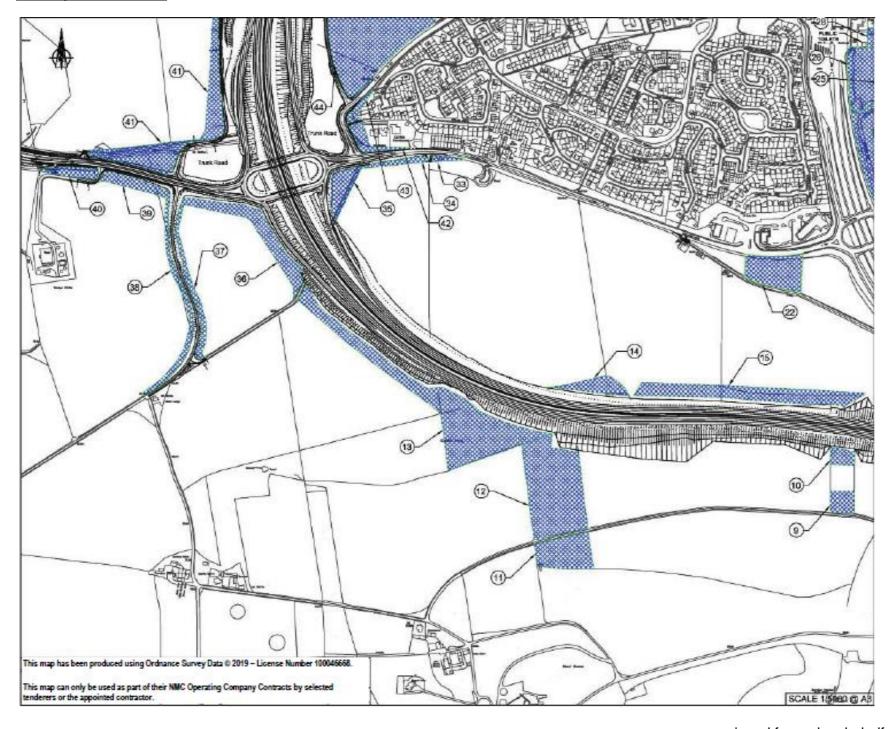
#### Drawing No 1.3.2 - 009



	signed for and on benain	of the Scottish Millisters		signed for and on benain	OI .
b	y		by	′	
0	n	Authorized Cignoton			Director/Company Coerctory/
а	t	Authorised Signatory	on		Director/Company Secretary/ Authorised Signatory*
			at		rationed eightfoly

#### **South East Unit**

#### Drawing No 1.3.2 - 010



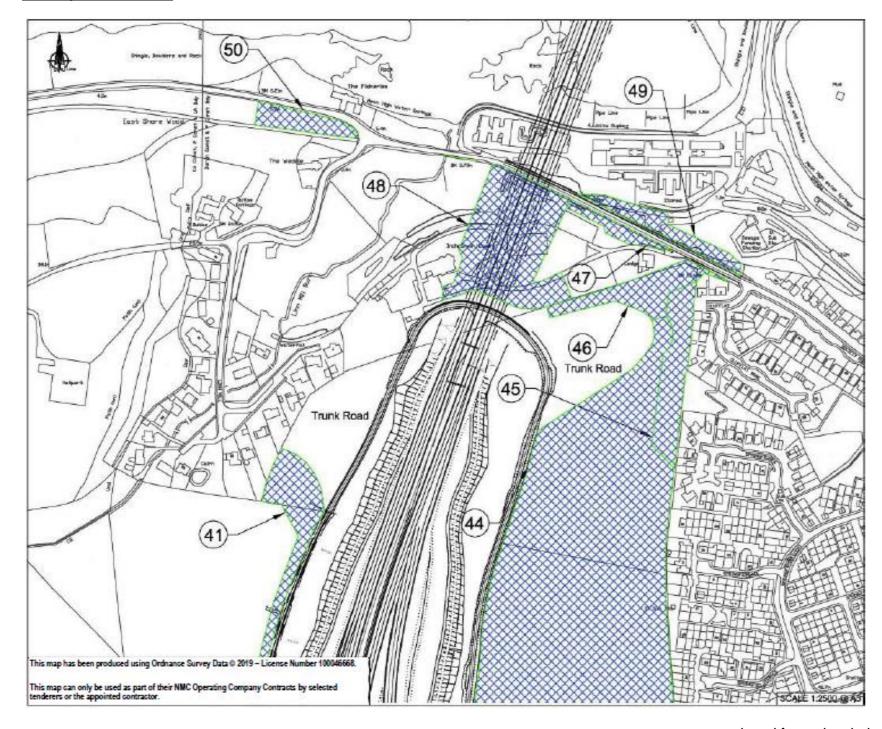
	signed for and on behalf	of The Scottish Ministers	signed for and on behalf	of
b	у		by	
0	n	Authorised Signatory		Director/Company Secretary/
at		Additionated Signatory	on	Authorised Signatory*
			at	, idi.ioiiood Cignatory

Schedule 2

17

#### **South East Unit**

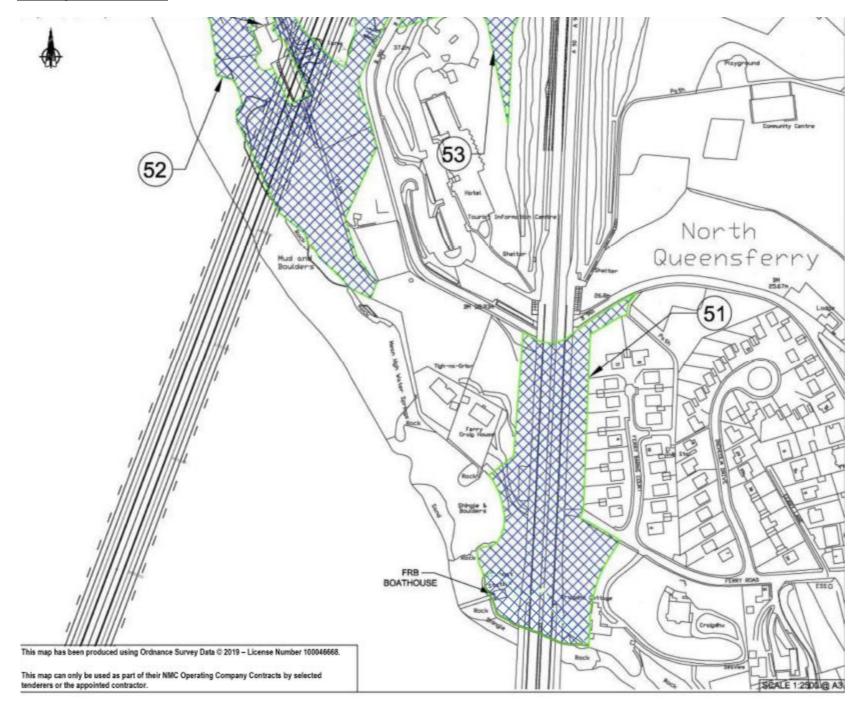
#### Drawing No 1.3.2 - 011



	signed for and on behalf	of The Scottish Ministers	signed for and on behal	f of
b	y		by	
0	n			
_	1	Authorised Signatory	on	Director/Company Secretary/
a	ι			Authorised Signatory*
			at	

#### **South East Unit**

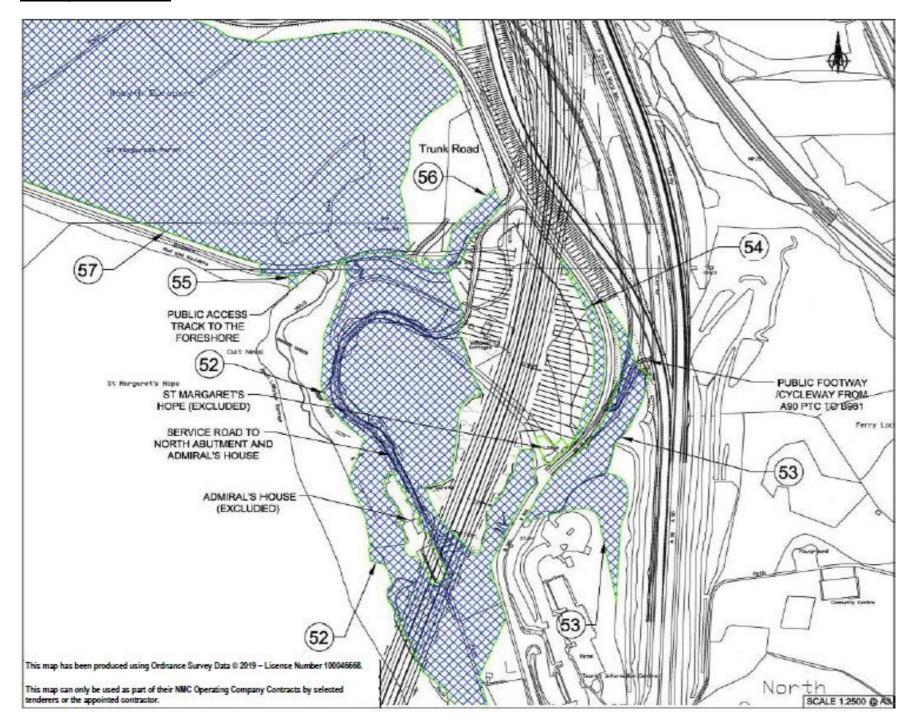
# Drawing No 1.3.2 - 012



,	signed for and on behalf	of The Scottish Ministers		signed for and on behalf	of
by			by	,	
on		Authorised Signatory			Director/Company Secretary/
at		Admonaca digrictory	on	Authorised Signatory*	
			at		Additions a dignatory *

#### **South East Unit**

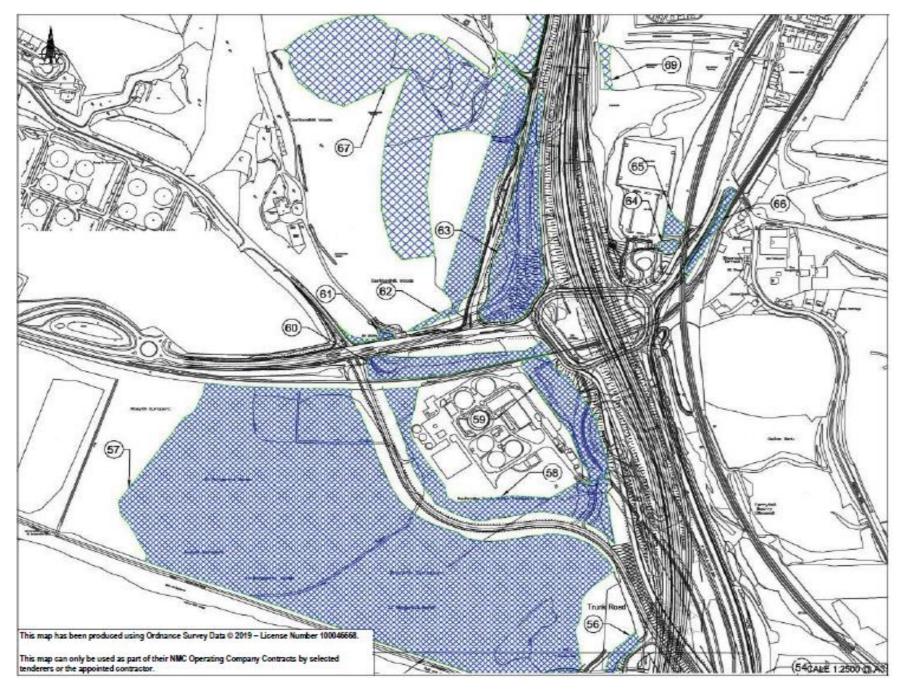
#### <u>Drawing No 1.3.2 - 013</u>



signed for and on behalf	of The Scottish Ministers	signed for and on behalf	f of
у		by	
on	Authorised Signatory		Director/Company Secretary
ıt	,	on	Authorised Signatory*
		at	

#### **South East Unit**

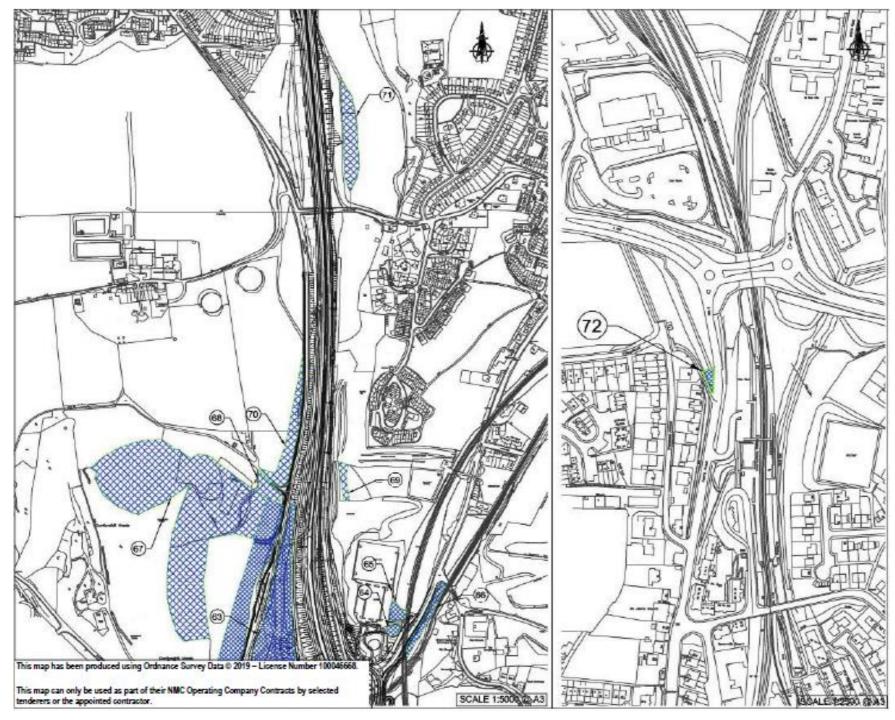
#### Drawing No 1.3.2 - 014



signed for and on behalf of The Scottish Ministers			signed for and on behalf of			
b	<b>/</b>		b	у		
OI	n	Authorised Signatory			Director/Company Secretary/	
at	·	Authorised Signatory	Ol	n	Authorised Signatory*	
			a	t	Authorised Signatory*	

# South East Unit

# Drawing No 1.3.2 - 015



signed for and on behalf	of The Scottish Ministers	signed for and on behalf of		
by		by		
on	Authorised Signatory		Director/Company Secretary/	
at	,	on at	Authorised Signatory*	

#### **South East Unit**

Attachment 1.4 Trunk roads outside boundaries of unit at commencement of service date

Table 1.4.1 Trunk roads outside boundaries of unit at commencement of service date

Item	Description
	Degree and interest Old and deduction at Degree and interest (Ocasticle Ministeres) Objections
1	Penmanshiel Old underbridge at Penmanshiel (Scottish Ministers' Structure reference number Al 40) at Ordnance Survey co-ordinates 379700,666600.
2	Syphon underbridge at Penmanshiel (Scottish Ministers' Structure reference number Al 41) at Ordnance Survey co-ordinates 379600,667300.
3	Clydes Old underbridge near Roberton (Scottish Ministers' Structure reference number A702 9) at Ordnance Survey co-ordinates 294100,626700.
4	Wall No. 4 (91m) retaining wall at Edinburgh (Scottish Ministers' Structure reference number A720S 160 W3) at Ordnance Survey co-ordinates 320250,669000.
5	Railway Thrust Pipe at Hermiston, Edinburgh at Ordnance Survey coordinates 318065,671220.
6	Union Canal Bridge at Hermiston, Edinburgh (Scottish Ministers' Structure reference number M8 1-1 90) at Ordnance Survey co-ordinates 317887,670466.
7	Burghmuir Depot at Linlithgow by M9 Junction 3.
8	Ferry Pier upstream from Kincardine Bridge north shore together with its main drainage system
9	The following items concerning the Forth Bridge and Queensferry Crossing are included:
	(i) items shown on Drawing No 1.3.2 - 016 including:

#### **South East Unit**

(a)	Ferrymuir Gait from the B800 leading generally northwards for a distance of 0.3 kilometres or thereby to the public car park,
(b)	the public car park at Ferrymuir Gait,
(c)	the access road from the public car park entrance to the Traffic Scotland National Control Centre car park,
(d)	the Traffic Scotland National Control Centre car park,
(e)	the Forth Road Bridge car park,
(f)	the Forth Road Bridge access road from the Forth Road Bridge depot to the Forth Road Bridge storage area, and
(g)	the grassed area to the north of the Traffic Scotland National Control Centre building.
(ii)	items shown on Drawing No 1.3.2 - 007 including:
(a)	the Forth Road Bridge public viewing area,
(b)	the building containing the public toilet and the kiosk,
(c)	the Hopetoun Site Office, and
(d)	the Forth Road Bridge boathouse,
(iii)	areas of land used for:
(a)	Landscape Areas as referred to in the routine maintenance and management function of the Integrated Roads Information System,
(b)	snow fences, and
(c)	other such features,
	in accordance with the provisions of this Contract.
(iv)	variable message sign Structures that are part of the Traffic Scotland Equipment, listed in Table 1.4.1 B "Structures outwith the Trunk Road boundary".
(v)	advance direction signs with integrated variable message signs, listed in Table 1.4.1 C "Advance Direction Signs outwith the Trunk Road boundary but included in Network 1".

#### **South East Unit**

(vi)	ite	ems shown on	Drawing No 1.3.2 - 013 including:		
	` ,	Public footway / cycleway from A90 PTC, formerly the A90, to the B981,			
	` '	Service road to the North Abutment of the Queensferry Crossing and Admiral's House, and			
	(c) P	ublic access tra	ack linking to the foreshore.		
(vii	) are	as of land used	d for:		
	m	Landscaped Areas as referred to in the routine maintenance and management function of the Integrated Roads Information System, and			
	(b) sı	snow fences,			
	in	in accordance with the provisions of this Contract.			
(vii	i) traf	traffic signals, associated equipment, ducts and chambers at:			
		(a)	Queensferry Junction including on the roundabout and approach roads, and		
		(b)	Ferrytoll Junction including intersections on Ferry Toll Road to the west of Ferrytoll Roundabout.		
(ix)	par	parcels of land identified in Table 1.4.1 A			
(x)		all boundary fences on the A90 at Scotstoun Junction and around or within parcels of land identified in Table 1.4.1 A of this attachment			

Table 1.4.1 A Parcels of land included in the Unit					
Identifier	Name	Drawing No			
32	Land under the Forth Road Bridge between dismantled railway and the Firth of Forth	1.3.1 - 007			
31	Hopetoun Crossroads North	1.3.1 - 007			

#### **South East Unit**

30	Hopetoun Crossroads South	1.3.1 - 007
28	Forth Road Bridge car park	1.3.1 - 007
29	North of the Traffic Scotland National Control Centre building	1.3.1 - 007
27	Traffic Scotland National Control Centre car park	1.3.1 - 007
25	Access road from the public car park entrance to the Traffic Scotland National Control Centre	1.3.1 - 007
26	Public car park at Ferrymuir Gait	1.3.1 - 007
24	Forth Road Bridge storage area	1.3.1 - 007
23	Ferrymuir Gait	1.3.1 - 007
22	Land at Echline Triangle	1.3.1 - 007
21	Land by Kirkliston Road East	1.3.1 - 007
51	Land between the Firth of Forth and B981	1.3.1 - 007
72	Station Garage at the junction of B981, Chapel Street and Chapel Place, Inverkeithing	1.3.1 - 015
1	Kirkliston Shelter Belt 1	1.3.1 - 008
2	Kirkliston Shelter Belt 2	1.3.1 - 008
3	Kirkliston Shelter Belt 3	1.3.1 - 008
4	Culvert outfall	1.3.1 - 008
5		1.3.1 - 009
6		1.3.1 - 009
7		1.3.1 - 009
8		1.3.1 - 009
9		1.3.1 - 010
10		1.3.1 - 010

#### **South East Unit**

11	1.3.1 - 010
12	1.3.1 - 010
13	1.3.1 - 010
14	1.3.1 - 010
15	1.3.1 - 010
16	1.3.1 - 009
17	1.3.1 - 009
18	1.3.1 - 009
19	1.3.1 - 009
20	1.3.1 - 009
33	1.3.1 - 010
34	1.3.1 - 010
35	1.3.1 - 010
36	1.3.1 - 010
37	1.3.1 - 010
38	1.3.1 - 010
39	1.3.1 - 010
40	1.3.1 - 010
41	1.3.1 - 010
42	1.3.1 - 010
43	1.3.1 - 010
44	1.3.1 - 010
45	1.3.1 - 011
46	1.3.1 - 011
47	1.3.1 - 011
48	1.3.1 - 011

#### **South East Unit**

49	1.3.1 - 011
50	1.3.1 - 011
52	1.3.1 - 013
53	1.3.1 - 013
54	1.3.1 - 013
55	1.3.1 - 013
56	1.3.1 - 013
57	1.3.1 - 014
58	1.3.1 - 014
59	1.3.1 - 014
60	1.3.1 - 014
61	1.3.1 - 014
62	1.3.1 - 014
63	1.3.1 - 014
64	1.3.1 - 014
65	1.3.1 - 014
66	1.3.1 - 014
67	1.3.1 - 014
68	1.3.1 - 015
69	1.3.1 - 014
70	1.3.1 - 015
71	1.3.1 - 015

**South East Unit** 

# Table 1.4.1 B – Structures outwith the Trunk Road boundary

Structure	Туре	Structure	Other	Route	Easting	Northing	Location
Purpose	(Gantry,	Referenc	Referen				Description
	Cantilever,	e Number	ce				
	Centrally		Number				
	mounted)						
							A90 N East of
VMS	Cantilever	A90 0 G1	K2	A90	315341	677109	Dalmeny
							A921W ¼ mile E
	Post	M90 1-1					of M90 J1
VMS	mounted	G19	J1	A921	312461	683528	Admiralty
		M90 1-1					A921W ¾ mile E
VMS	Cantilever	G11	J5	A921	313540	683519	of M90 J1
	Post						
VMS	mounted	A90 0 G10	K1	A90	318735	674926	A90N, Barnton
	Post						
VMS	mounted	A90 0 G11	TBC	A90	319561	674982	A90, Clermiston
							A921W ¼ mile E
	Post	M90 1-1					of M90 J1
VMS	mounted	G19	J1	A921	312461	683528	Admiralty

Table 1.4.1 C – Advance Direction Signs outwith the Trunk Road boundary but included in Network 1

Location	FRC Sign	FRC Sign Face Drawing
	Ref	
	012-004	
B980	(39)	FRC-FITS-JG-DWG-1200-039,RO7
	012-003	
Castle Drive	(40)	FRC-FITS-JG-DWG-1200-040,R08

#### **South East Unit**

	012-002	
A823	(41)	FRC-FITS-JG-DWG-1200-041,
		FRC-P-SRM-003-D-NT-SIG-12107-
KMD towards Ferrytoll Junction	107.28(.18)	C1
Hope Street towards Ferrytoll		FRC-P-SRM-003-D-NT-SIG-12108-
Junction	108.11	C1
		FRC-P-SRM-008-D-NT-SIG-12120-
A904 East at Echline Junction	120.13	C2
		FRC-P-SRM-008-D-NT-SIG-12121-
A904 West Echline Junction	121.03	C1
		FRC-P-SRM-008-D-NT-SIG-12121-
A904 East at Queensferry Junction	121.09	C1
		FRC-P-SRM-008-D-NT-SIG-12121-
A904 West at Queensferry Junction	121.10	C1

#### **South East Unit**

#### **Attachment 1.5 Trunk Roads Excluded from Unit**

**Table 1.5.1 Trunk Roads Excluded From Unit** 

Item	Description
1	Hendersons Road Overbridge (SM Structure ref number A1 10) at Ordnance
	Survey co-ordinates 394400, 661200.
2	Westburn Rail Overbridge (SM Structure ref number A720 190) at Ordnance
	Survey co-ordinates 319507, 669636.
3	Hillwood Rail Overbridge (SM Structure ref M8S 2-3-7) at Ordnance Survey co-
	ordinates 312600, 672100.
4	Birdsmill Rail Overbridge (SM Structure ref M8 2-3-35) at Ordnance Survey co-
	ordinates 310670, 671240.
5	The electronic components of variable message signs that are the responsibility
	of the Traffic Scotland Operations and Infrastructure Services Contractor. For
	the avoidance of doubt, variable message sign Structures are the responsibility
	of the Operating Company.
6	the following items shown on Drawing No 1.3.2 – 007 are excluded:
	a) the Ferrymuir Gait service station,
	b) the Ferrymuir Gait service station signs,
	c) the Traffic Scotland National Control Centre and adjacent paving, and
	d) the substation at the Traffic Scotland National Control Centre.
	e) the electronic components of variable message signs that are the
	responsibility of the Traffic Scotland Operations and Infrastructure
	Services Contractor. For the avoidance of doubt, the electronic
	components of variable message signs which were formerly the
	responsibility of FETA will be the responsibility of the Operating Company under this Contract during the Service Delivery Period. All
	Company under the Contract during the Convoc Benvery I chod. All

#### **South East Unit**

	variable message sign Structures are the responsibility of the
	Operating Company.
7	the following items shown on Drawing No 1.3.2 – 013 are excluded:
	a) Admiral's House,
	b) St Margaret's Hope, and
	c) the electronic components of variable message signs that are the
	responsibility of the Traffic Scotland Operations and Infrastructure
	Services Contractor. For the avoidance of doubt, variable message
	sign Structures are the responsibility of the Operating Company.

#### **South East Unit**

# **Attachment 1.6 Statutory Functions Delegated to Operating Company**

# **Table 1.6.1 Various Legislation**

Item	Description
1.	The function of the Secretary of State as roads authority conferred by or under
	section 2 of the Local Government (Omnibus Shelters and Queue Barriers)
	(Scotland) Act 1958(1) (power of roads authority to consent to provision of
	omnibus shelters etc. on roads) in relation to giving and withholding consent and
	attaching conditions to any consent.
	The five sties of the County of Ctate or words with seith conferred by an under
2.	The function of the Secretary of State as roads authority conferred by or under
	section 25(2) of the Water (Scotland) Act 1980(2) (power of roads authority to
	consent to provision of drinking fountains or troughs on roads) in relation to giving
	and withholding consent.
3.	The function of the Secretary of State as a person having an interest in land as
0.	roads authority conferred by or under section 7(4) of the Litter Act 1983(3) (power
	of persons having an interest in land to consent to placing litter bins thereon) in
	relation to giving and withholding consent and arranging terms of any consent.
	relation to giving and withholding consent and arranging terms of any consent.
4.	The function of the Secretary of State as traffic authority conferred by or under
	section 65(1) of the Road Traffic Regulation Act 1984(4) (power of traffic authority
	to place traffic signs on or near roads) in relation to the power to cause or permit
	traffic signs to be placed on or near a road.

#### **South East Unit**

#### Table 1.6.2 Roads (Scotland) Act 1984

Item	Desc	cription
5.	The	functions of the Secretary of State as roads authority conferred by or under
	the f	ollowing provisions of the Roads (Scotland) Act 1984(5):—
	(a)	section 2(1) (powers and duties of the Secretary of State with respect to trunk roads etc.);
	(b)	section 4(1) (power of the Secretary of State to enter into agreements with
		local roads authorities for them to carry out his functions as roads authority
		for trunk roads etc.) but only for carrying out those roads authority functions
		specified in sub-paragraph (a) above and sub-paragraphs (c) to (aj) below;
	(h)	section 34 (duty of roads authority with respect to snow and ice on roads);
	(j)	section 50 (power of roads authority to plant trees, shrubs etc. within road boundary);
	(1-)	
	(k)	section 51 (power of roads authority to consent to persons planting trees, shrubs etc within road boundary);
	(I)	section 56(7) (power of roads authority to consent to works and excavations in roads);
	(m)	section 57(8) (power of roads authority with respect to dangerous works in roads);

#### **South East Unit**

section 58 (power of roads authority to permit occupation of parts of roads
for deposit of building materials etc.);
section 59(9) (power of roads authority with respect to obstructions in road
section 60(10) (power of roads authority to fence and light obstructions an excavations in roads on default of person required to do so and to recover the expenses thereof);
section 61(11) (power of roads authority to give permission to place and maintain etc. appliances in roads);
section 63 (power of roads authorities with respect of new accesses over
verges and footways); section 64 (power of roads authority to consent to statutory undertakers
using appliances or vehicles on footways, footpaths and cycle tracks);
section 66 (power of roads authorities with respect to maintenance of vaul and cellars etc. under roads);
section 67 (power of roads authority with respect to doors etc opening outwards into roads);
section 85(12) (power of roads authority to permit deposit of builders' skips on roads);

#### **South East Unit**

(w)	section 86 (power of roads authority to remove or reposition builders' skips and to recover the expenses thereof);
	מוע נט ופנטיפו נוופ פאףפווספס נוופופטון,
(x)	section 87 (power of roads authority with respect to unauthorised structures erected on roads);
(y)	section 88 (power and duty of roads authority with respect to projections impeding or endangering road users);
(z)	section 89 (power and duty of roads authority with respect to accidental obstructions in roads);
(aa)	section 90 (power of roads authority to consent to placing bridges, beams, rails, pipes, cables etc. over roads);
(ab)	section 91 (power of roads authority to prevent danger to roads from nearby vegetation and fences etc. or from inadequate retaining walls) except subsection (5);
(ac)	section 92 (power of roads authority with respect to trees etc. planted within 5 metres of edge of carriageways);
(ad)	section 93 (power of roads authority to protect road users from roadside dangers);

#### **South East Unit**

(af)	section 95 (power of roads authority to recover expenses of removing mud
	etc. deposited from vehicles onto roads so as to be dangerous);
(ag)	section 98(13) (power of roads authority with respect to stray and other
	animals on roads);
(ah)	section 99 (power of roads authority with respect to the prevention of flow of
	water etc. onto roads);
(ai)	section 120 (duty of road authority to have regard to the needs of disabled
	and blind persons when executing works etc. in roads);
(aj)	section 141 (power of roads authority to execute works etc. on default of
	person required to do so) but only in relation to those functions specified in
	the foregoing sub-paragraphs of this paragraph.

#### **South East Unit**

#### Table 1.6.3 New Roads and Street Works Act 1991

Item	Desc	cription
6.	Tho	functions of the Secretary of State as road works authority conferred by or
0.		er the following provisions of the New Roads and Street Works Act 1991(14):—
	(a)	section 109 (power of road works authority to permit execution of works
		and power to substitute existing permission with new one);
	(c)	section 115 (power of road works authority to give directions as to timing of road works);
	(d)	section 117 (power of road works authority to restrict road works following substantial works carried out for road purposes);
	(e)	section 118 (duty of road works authority to co-ordinate execution of works of all kinds on roads);
	(f)	section 122 (power of road works authority to designate roads as having special engineering difficulties);
	(g)	section 123 (power of road works authority to designate roads as traffic sensitive);
	(h)	section 131 (power of road works authority with respect to reinstatement of roads by undertakers).

South E	East Unit			

# Table 1.6.4 Local Government etc. (Scotland) Act 1994

Item	Description
7.	The function of the Secretary of State conferred by or under section 150 of the
	Local Government etc. (Scotland) Act 1994(16) (power of the Secretary of State to
	place mandatory traffic signs on roads in extraordinary circumstances).

#### **South East Unit**

#### **Attachment 1.7 Statutory Functions Retained by Scottish Ministers**

# Table 1.7.1 Roads (Scotland) Act 1984

Desc	ription				
The functions of the Secretary of State as roads authority conferred by or under					
the following provisions of the Roads (Scotland) Act 1984(5):—					
(c)	section 24 (power of roads authority to alter levels of roads);				
(d)	section 25 (duty of roads authority to provide footways);				
(e)	section 28 (power of roads authority to provide fences etc. to safeguard users of roads);				
(f)	section 29 (further provisions as to fences etc.);				
(g)	section 30 (power of roads authority to provide barriers or other works for protecting roads against hazards of nature);				
(i)	section 35(6) (power of roads authority to provide lighting for roads);				
	(c) (d) (e) (g)				

#### **South East Unit**

Table 1.7.2 New Roads and Street Works Act 1991

Item	Desci	ription	
6.	The functions of the Secretary of State as road works authority conferred by or under the following provisions of the New Roads and Street Works Act 1991(14):—		
	(a)	section 109 (power of road works authority to permit execution of works and power to substitute existing permission with new one);  Operating Company to provide advice on any conditions to be attached to permissions provided by Scottish Ministers,	
	(b)	section 112(B) (duty to enter certain information in the Scottish Roads Works Register) as amended by the Transport Scotland Act 2005; Operating Company to enter into the Scottish Road Works Register all the information which is the duty of the Scottish Ministers	
	(c)	section 115 (3), (5), (6) (Power to give directions as to timing of works)  Operating Company to provide information on any appeals against directions as to timing of works, offences and advice on any actions to be taken by Scottish Ministers.	
	(d)	section 117 (6) (Restrictions on works following substantial works carried out for road purposes)  Operating Company to provide information on any offences and advice on any actions to be taken by Scottish Ministers.	
	(g)	section 123 (2) (Traffic sensitive roads)	

#### **South East Unit**

ed to enable
on to
costs to be taken by
e t

# Table 1.7.3 Environmental Protection Act 1990 (As Amended)

Item	Description
7.	The functions of the Secretary of State as road works authority conferred by or under the following provisions of the Environmental Protection Act (1990) (As amended)
	<ul> <li>(a) Section 89 Duty to keep land and highways clear of litter etc.</li> <li>Operating Company to keep the Trunk Roads of the Unit clear of litter and in accordance with Code of Practice for Litter and Refuse (Scotland) 2018</li> </ul>

**South East Unit** 

Attachment 1.8 Local Requirements in Relation to Transfer and Suspension of Operating Company Responsibilities

1.8.1. The Operating Companies inspection and maintenance obligations contained within Paragraphs 4.15.66 to 4.15.120 of Schedule 2 Scope Appendix 4 Attachment 4.15 Structures with Particular Requirements, in relation to the Queensferry Crossing are suspended from the Commencement of Service Date (16 August 2020) until midnight on the 27 September 2020. The Mobilisation Period obligations (and those required prior to Commencement of Service Date) are not suspended within said paragraphs